

CSXT Bramlett Road MGP Site Update





Site History

1917

Manufactured Gas Plant (MGP) built by Southern Public Utilities 1935

Duke Power became Owner 1952

MGP Ceased to Operate

1958

MGP Structures were Demolished

1967

Property
Transferred to
CSX Predecessor

1970-1980

MGP portion of the site used as a Trucking Facility

Post-1980

MGP portion was vacant





Early Assessment History

1992

Duke Energy began assessing soil and groundwater on the MGP portion of the Site

1993

DHEC notified Robert Vaughn that the landfill was unpermitted and to cease operations

1995

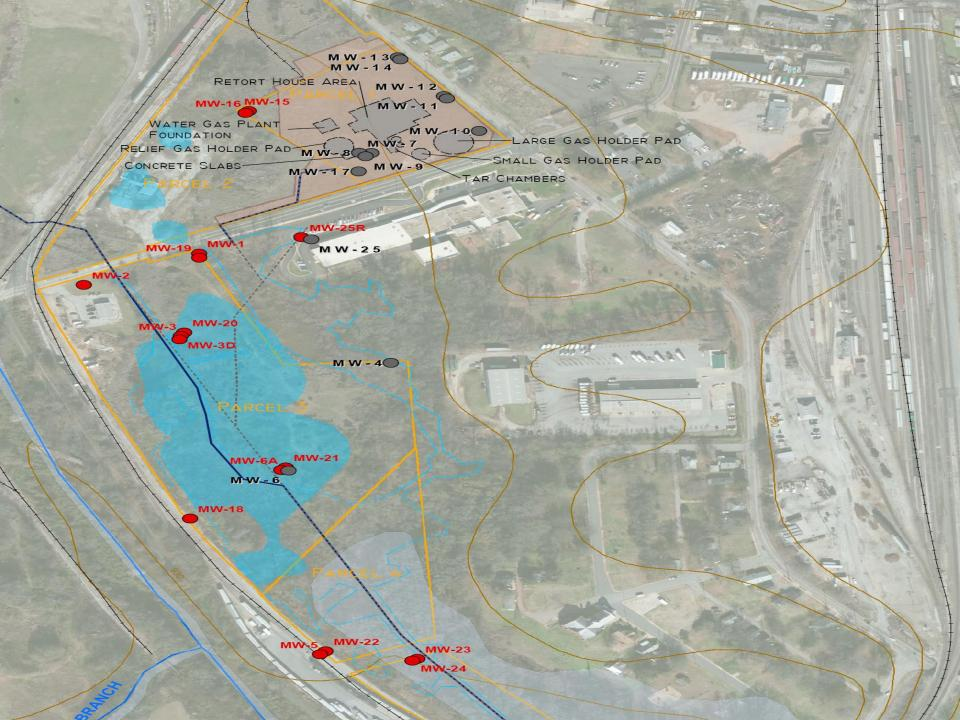
Investigation
was
conducted
on the
landfill
portion of
the Site

1996

8 monitoring wells installed

1999

18 additional monitoring wells installed





Removal Action

2000-2001

Removal Action at MGP property. Impacted soil was excavated from the MGP Site historical wastewater ditch north of Bramlett Road and Suburban Propane property.

66,000 tons removed.

2002-2016

Groundwater monitoring began with reports submitted to DHEC on a semiannual basis. The Removal Action Report was completed in 2003.
Groundwater Monitoring took place from 2003-2016.

Surface Exposure at MGP Site is Not a Risk Due to prior Removal Action

No Private Drinking Water Wells in Area

Risk Evaluation

Contaminated
Material is Beneath
the Landfill. Landfill
Capped

City Water Not Impacted



Voluntary Cleanup Contract

2013

DHEC sent a letter to CSX and Duke Energy requesting that they join the VCC Program

2015

Duke Energy
willing to enter
VCC without CSX
provided they
can negotiate
access to
complete the
assessment

2016

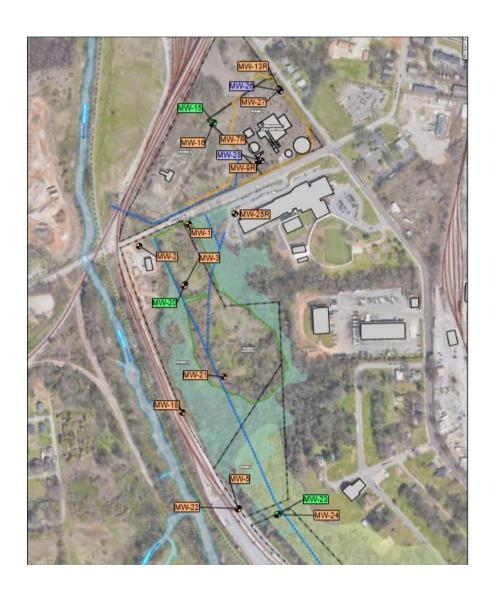
Responsible Party Voluntary
Cleanup Contract 16-5857-RP
executed by DHEC and Duke on
July 29, 2016. Required Duke to
conduct assessment and evaluate
cleanup alternatives. Public
Meeting held on October 4, 2016.



Groundwater Remedial Investigation began in 2017

Wells:

• 19





Groundwater RI Work Conducted

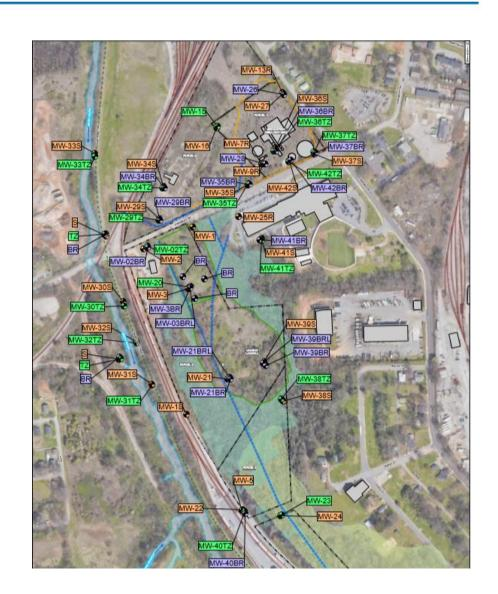
To Be Completed by Q1 2020

Wells completed:

• 61

Total Wells Expected:

• 70

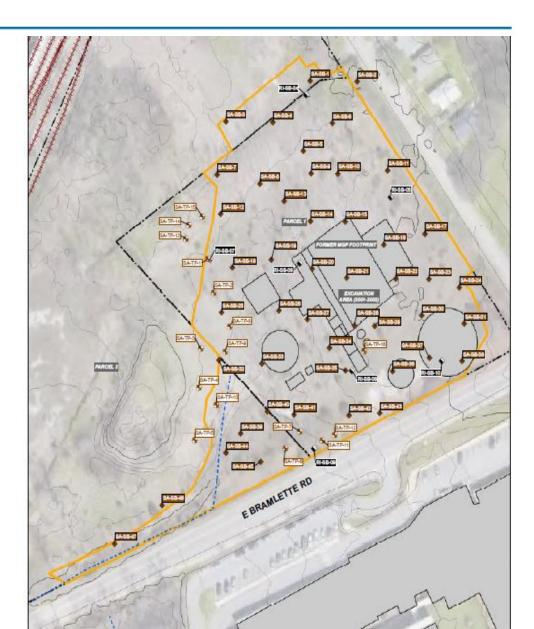




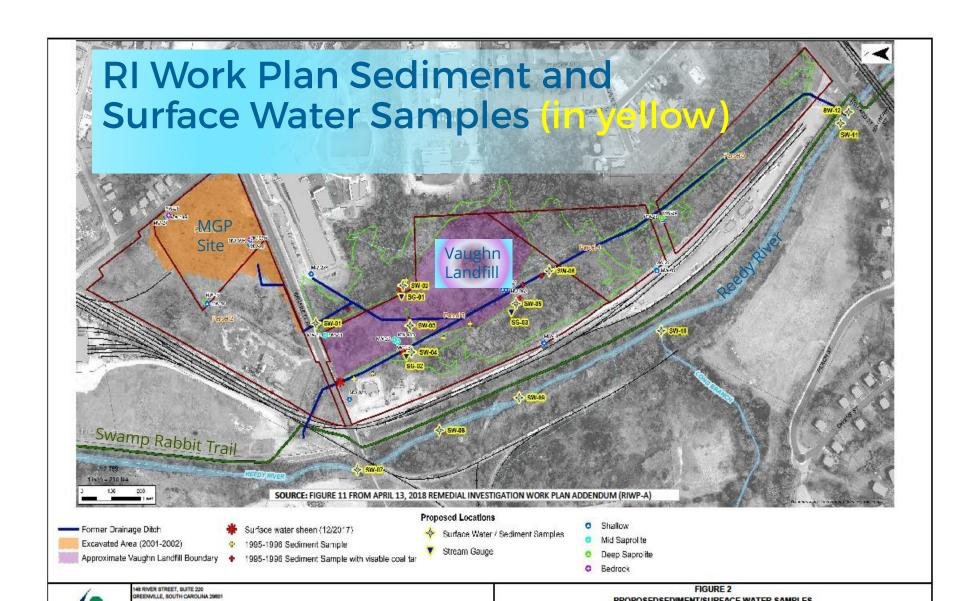
RI Work Conducted

Work in MGP Source Area:

- Completed subsurface geophysical survey
- Drilled 47 near surface soil borings
- 47 passive soil gas probes
- Excavated 16 test pits









Broad Street and Bramlett (Similarities)

Both MGP were discovered in 1988
Removals were conducted in the early 2000s
Bramlett 68,000 tons / Broad Street 54,000 tons
Broad Street VCC 2015, Bramlett VCC 2016
Bramlett 70 Wells / Broad 54 Wells (11)



Broad Street and Bramlett Differences

Broad Street Depth to Rock 10-15 feet

Bramlett Depth to Rock 30-50 feet

Broad Street No Wetlands Issues

Bramlett contamination in wetland and under landfill

Broad Street had an NRP contract for redevelopment and has vapor mitigation and groundwater monitoring ongoing



What happens next?

- Final Remedial Investigation Report (~July 2020)
- Public Meeting (Fall 2020)
- Vision for community and how cleanup will fit in with vision
- Evaluate cleanup alternatives/removal actions



Questions?

- https://www.scdhec.gov/Bramlett
- Or search for Bramlett Road Site on DHEC website