LUCK SALUDA **INITIAL EROSION & SEDIMENT CONTROL PLAN** FOR LUCK STONE CORPORATION SALUDA COUNTY, SOUTH CAROLINA AUGUST 2023 INDEX TO DRAWINGS

SITE

LUCK SALUDA DOUBLE BRIDGES ROAD BATESBURG, SC 29006

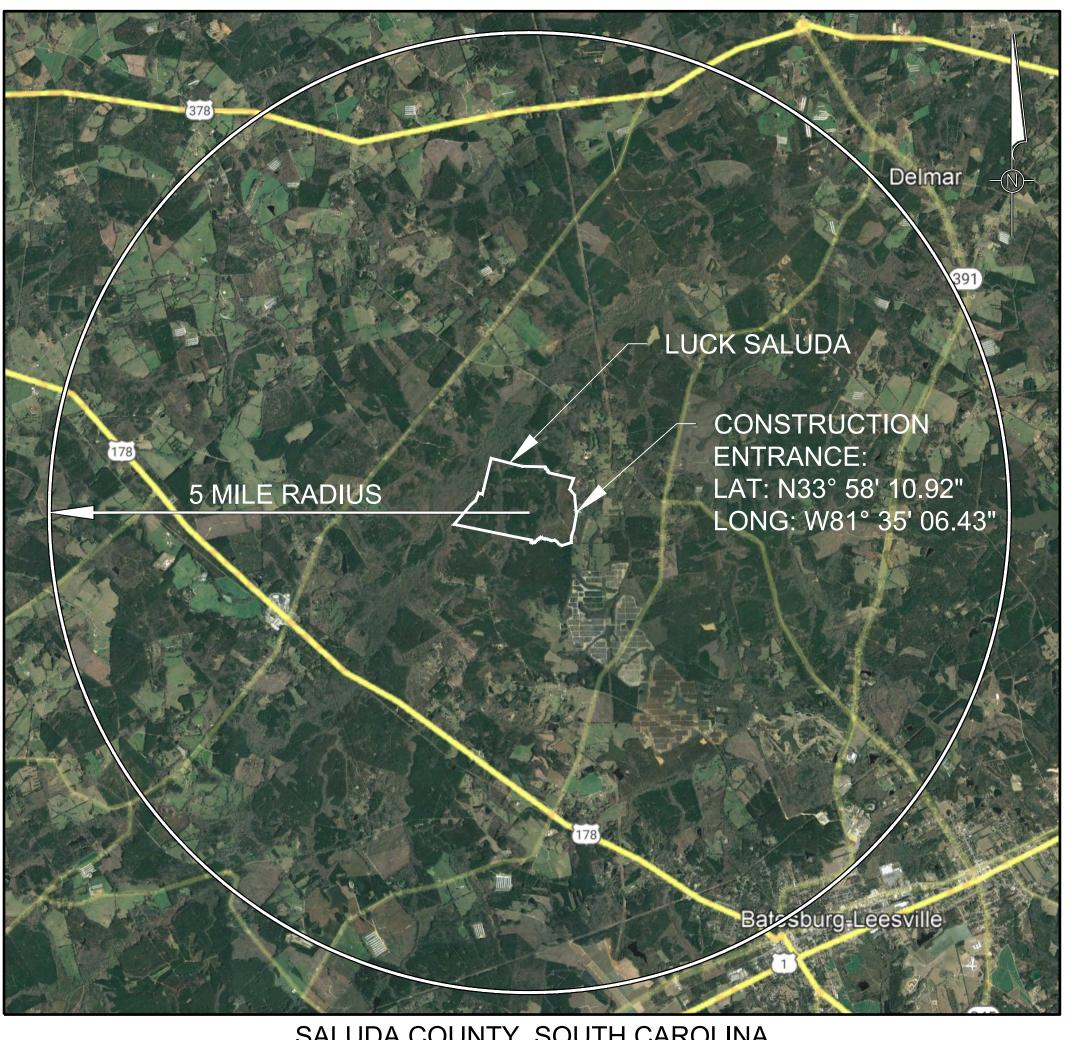
OPERATOR

CHUCK STILSON CHUCK.STILSON@LUCKCOMPANIES.COM (804) 784-6300

OWNER

LUCK STONE CORPORATION 515 STONE MILL DRIVE (PO BOX 29682) RICHMOND, VA 23242





SALUDA COUNTY, SOUTH CAROLINA **PROJECT SITE LOCATION** SCALE: 1" = 1 MILE



-HODGES, HARBIN, NEWBERRY & TRIBBLE, INC.

Consulting Engineers


3920 ARKWRIGHT ROAD, SUITE 101 - MACON, GEORGIA 31210 PHONE: (478) 743-7175 FAX: (478) 743-1703

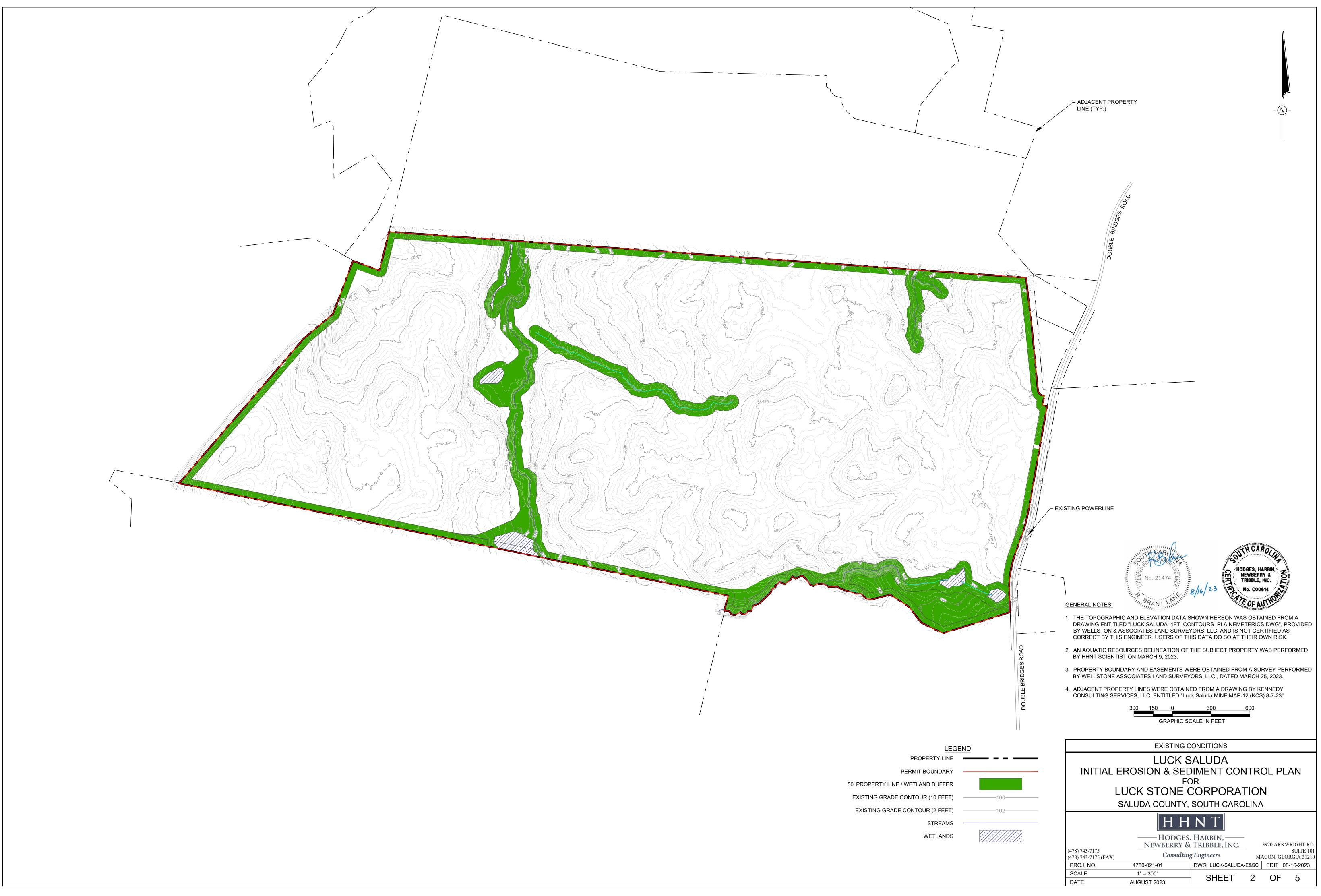
SHEET NO. DESCRIPTION TITLE SHEET **EXISTING CONDITIONS** INITIAL EROSION AND SEDIMENT CONTROL PLAN MISCELLANEOUS DETAILS

2

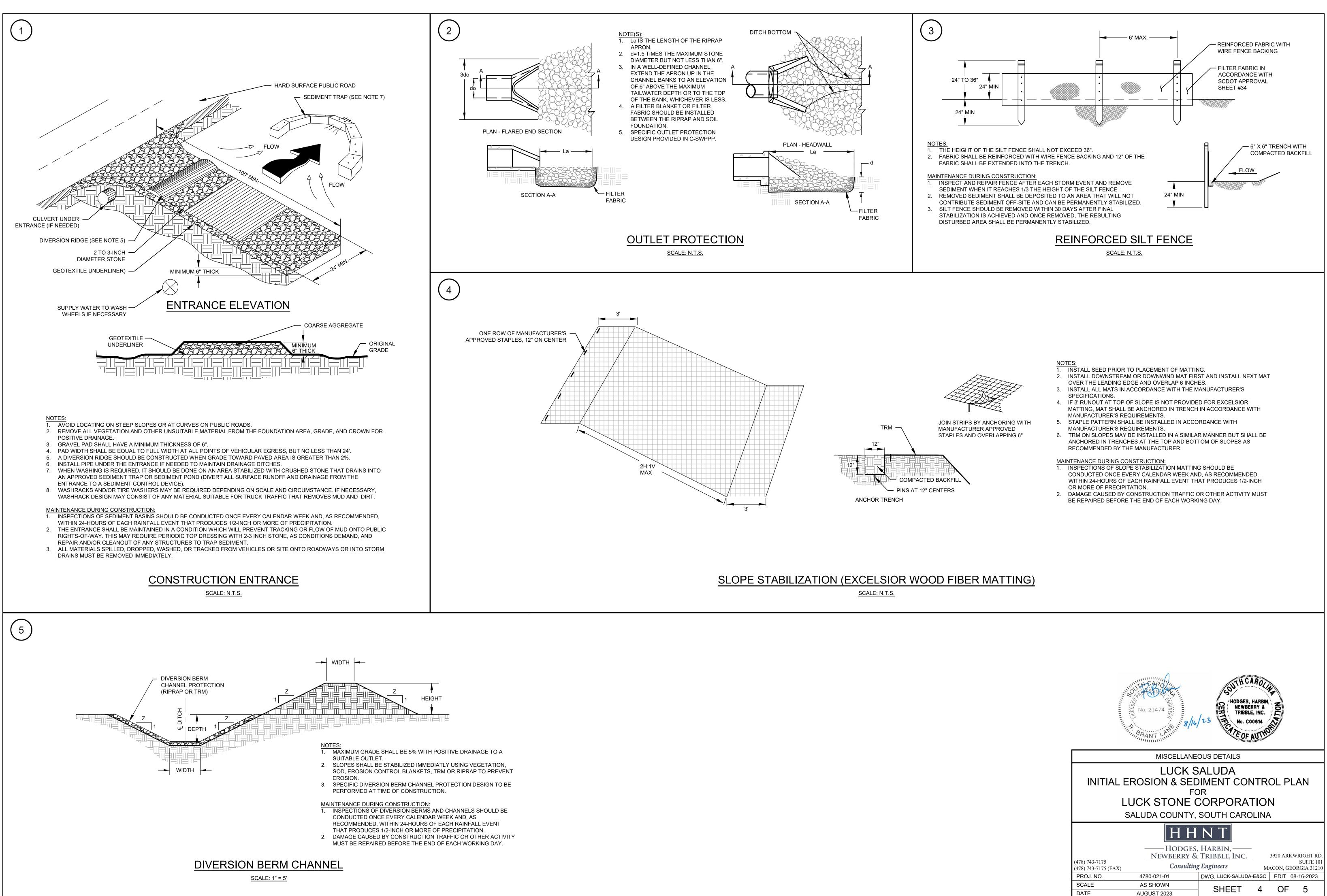
3

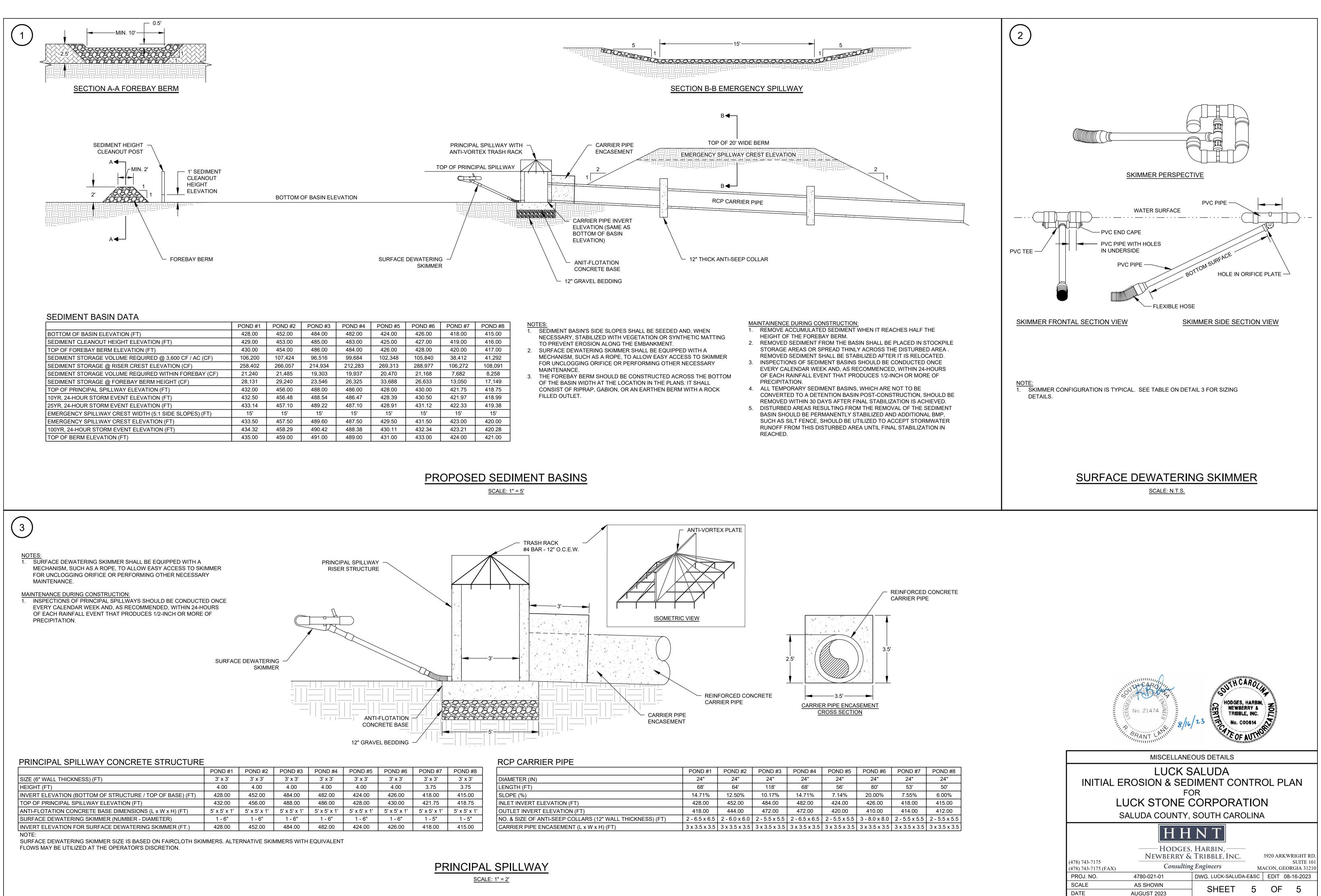
4-5











OND #8		POND #1	POND #2	POND #3	POND #4	POND #5	POND #6	POND #7	P
3' x 3'	DIAMETER (IN)	24"	24"	24"	24"	24"	24"	24"	
3.75	LENGTH (FT)	68'	64'	118'	68'	56'	80'	53'	
415.00	SLOPE (%)	14.71%	12.50%	10.17%	14.71%	7.14%	20.00%	7.55%	
418.75	INLET INVERT ELEVATION (FT)	428.00	452.00	484.00	482.00	424.00	426.00	418.00	
' x 5' x 1'	OUTLET INVERT ELEVATION (FT)	418.00	444.00	472.00	472.00	420.00	410.00	414.00	
1 - 5"	NO. & SIZE OF ANTI-SEEP COLLARS (12" WALL THICKNESS) (FT)	2 - 6.5 x 6.5	2 - 6.0 x 6.0	2 - 5.5 x 5.5	2 - 6.5 x 6.5	2 - 5.5 x 5.5	3 - 8.0 x 8.0	2 - 5.5 x 5.5	2 -
415.00	CARRIER PIPE ENCASEMENT (L x W x H) (FT)	3 x 3.5 x 3.5	3 x						