

# WCUA Annual Stakeholder Workgroup Update

November 15, 2021

South Carolina Department of Health and Environmental Control Healthy People. Healthy Communities.

## Option to Call In

If you are experiencing audio problems, join the virtual meeting by phone:

Or call in (audio only)

Conference phone number: +1864-558-7311, United States, Greenville

**AUDIO CONFERENCEING PIN: 147 336 483#** 



Exits the meeting. (If you accidentally exit the meeting, you can rejoin.)



### Using MS Teams

Close all other applications running on your computer and turn off other streaming services or devices at your location.



Mute your mic to minimize background noise



Turn off your camera until your turn to speak



Opportunity for comments following presentation



## Meeting Agenda

- Gathering Time
- Welcome & Overview of Virtual Meeting
- Permitting Update
- 2020 Reported Water Use Update
- Groundwater Conditions Update
- Statewide Water Update
- Q&A
- Adjourn



### How to Participate

Unmute to indicate you would like to speak

Unmuted lines will be called on to speak

Click the Hand Raise icon to be called on to speak



Hand Raise (click this icon to indicate you would like to speak)



Muted (no one in the meeting can hear you)



Unmuted (everyone in the meeting can hear you)



## Permitting Update

Courtney Kemmer



# Current WCUA Permitting Numbers

- -Designation November 2019
- 350 Permitted Facilities;
- 1,185 permitted wells
- 52 wells under construction
- 12 Registered Facilities; did not meet permitting threshold



# County Breakdown Permits and Wells

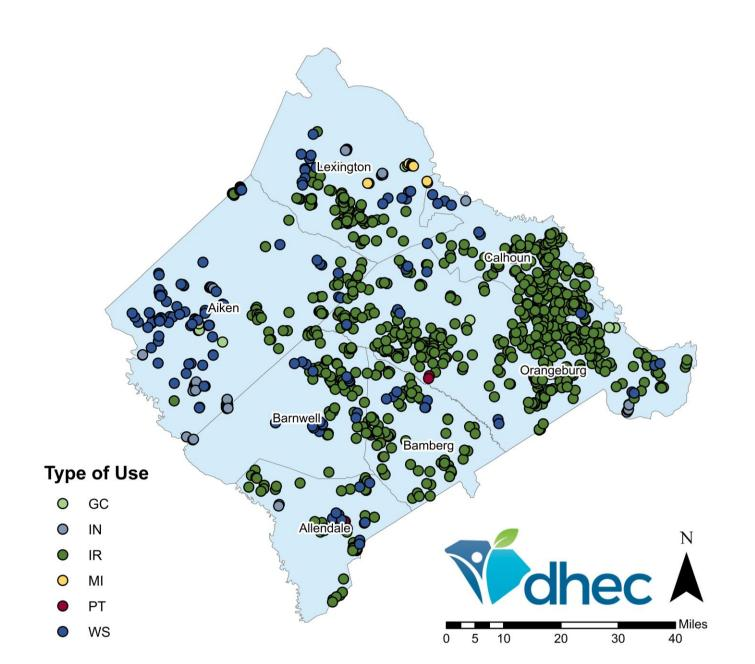
County	# of Permits	# of Wells
Aiken	47	204
Allendale	21	70
Bamberg	37	92
Barnwell	36	93
Calhoun	60	196
Lexington	31	124
Orangeburg	118	406
Total	350	1,185



# Type Use Breakdown Wells

Type Use	# of Wells	% of Total
Golf Course	10	0.84%
Industrial	67	5.65%
Irrigation	928	78.31%
Mining	11	0.93%
Power Thermal	7	0.59%
Water Supply	162	13.67%

#### **Western Capacity Use Wells by Use Type**

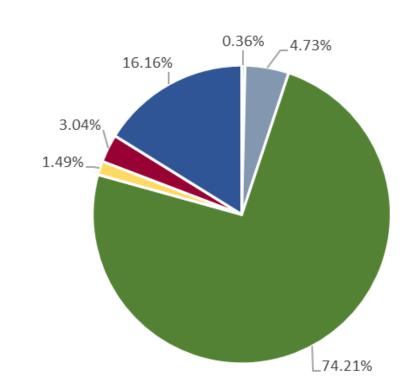




## Total Permitted Use Per Year by Type

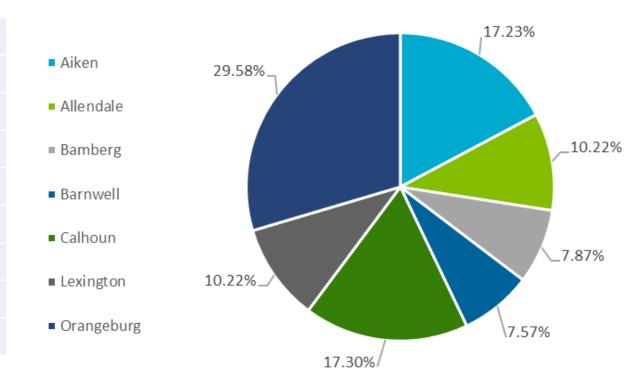
Type Use	MGY
GC	258.30
IN	3,358.52
IR	52,653.49
MI	1,058.49
PT	2,158.73
WS	11,463.91
TOTAL	70,951.44



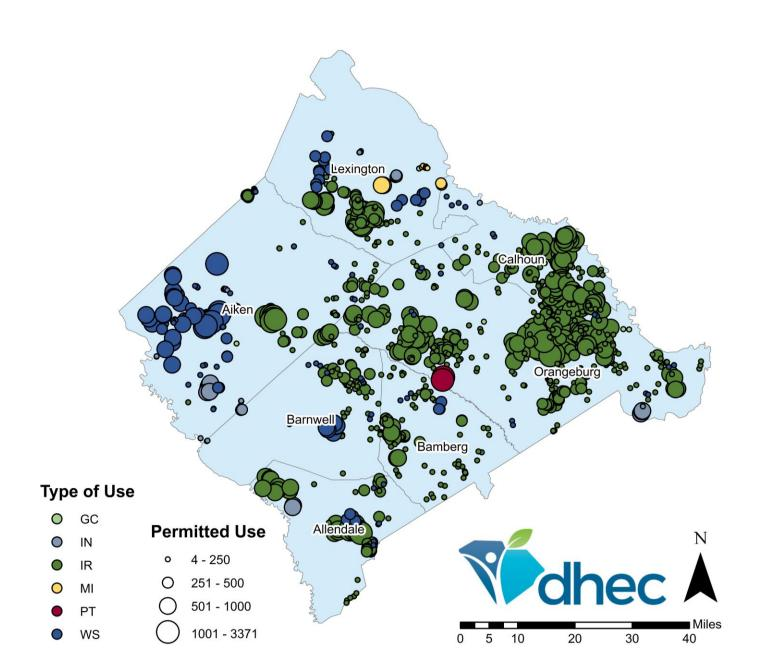


## Total Permitted Use Per Year by County

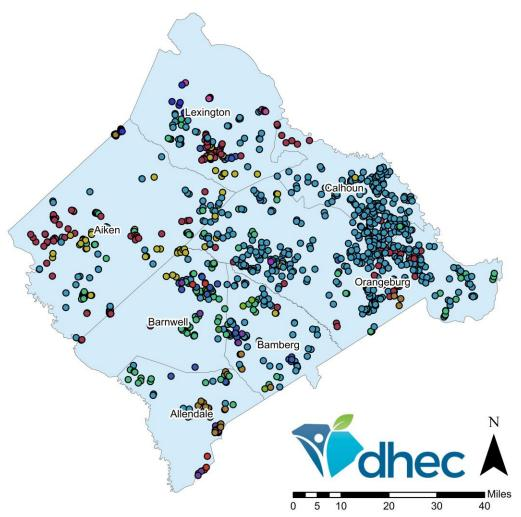
County	MGY
Aiken	12,223.77
Allendale	7,253.98
Bamberg	5,585.34
Barnwell	5,374.16
Calhoun	12,277.85
Lexington	7,249.10
Orangeburg	20,987.24
TOTAL	70,951.44



#### Western Capacity Use Wells by Use Type and Total Permitted Limit



#### Western Capacity Use Wells by Aquifer



#### **Aquifer**

- Surficial
- Upper Three Runs
- Upper Floridan
- Upper Floridan-Middle Floridan
- Middle Floridan

- Middle Floridan-Gordon
- Gordon
- Gordon-Crouch Branch
- Crouch Branch
- Crouch Branch-McQueen Branch

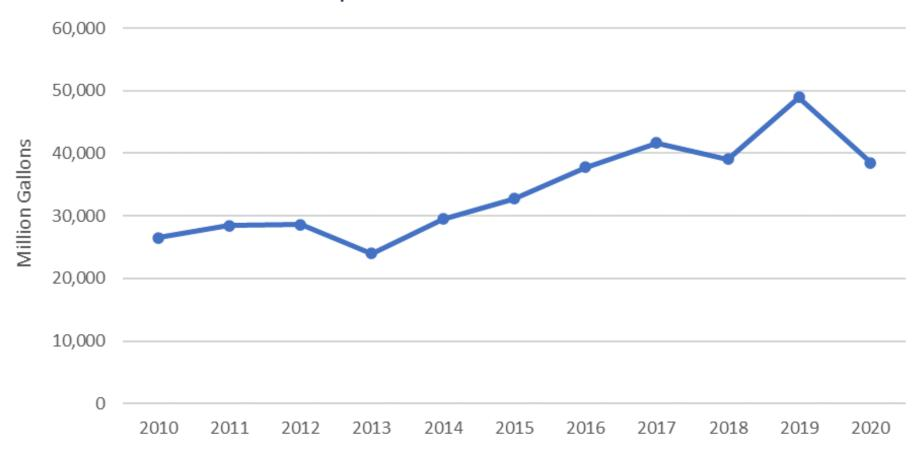
- Crouch Branch-Bed Rock
- McQueen Branch
- Charleston
- Bedrock

## 2020 Groundwater Use Update

Courtney Kemmer

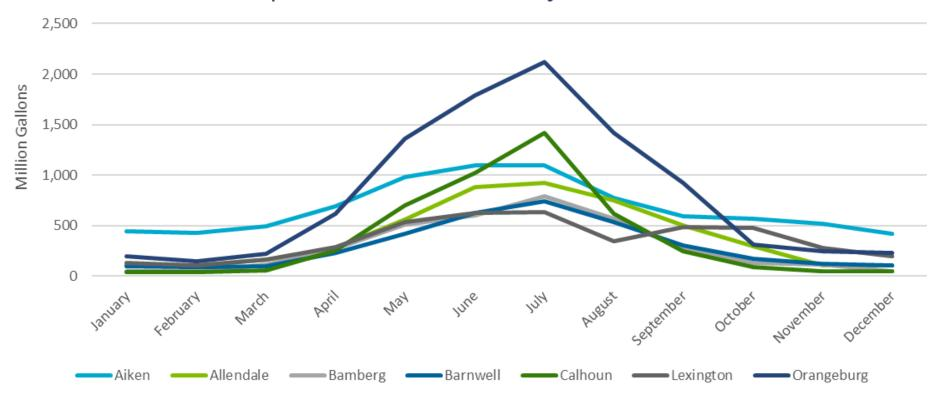
Healthy People. Healthy Communities.

#### Western Total Reported Groundwater Use, 2010-2020



Healthy People. Healthy Communities.

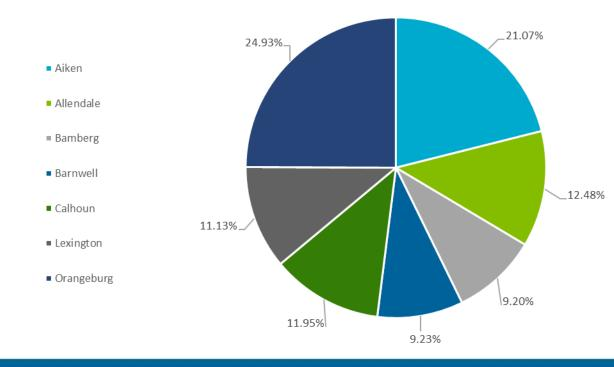
#### Reported Groundwater Use by Month, 2020



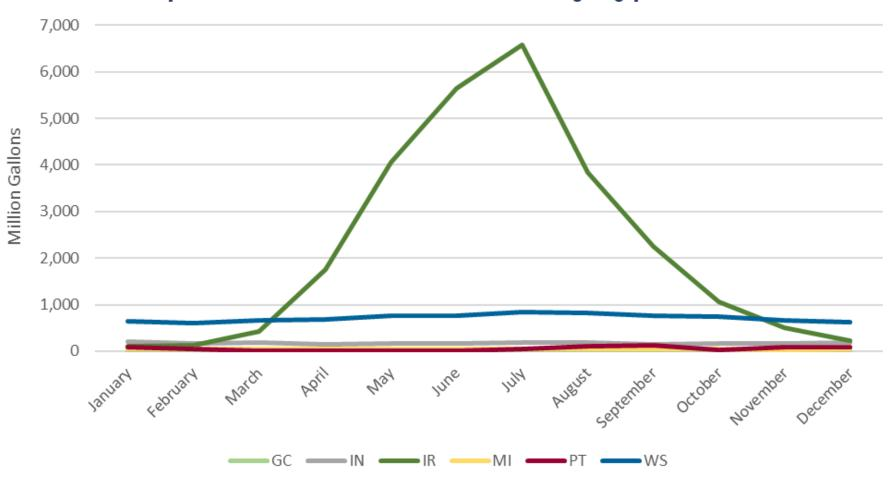
## Reported Groundwater Use by County, 2020

County	MGY
Aiken	8,103.40
Allendale	4,799.16
Bamberg	3,538.21
Barnwell	3,550.24
Calhoun	4,596.90
Lexington	4,280.44
Orangeburg	9,584.67
TOTAL	38,452.98

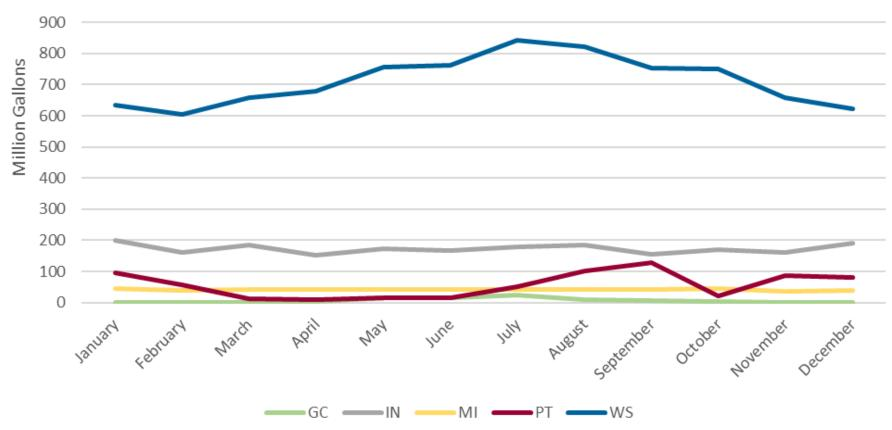
#### Reported Groundwater Use by County, 2020



#### Reported Groundwater Use by Type, 2020



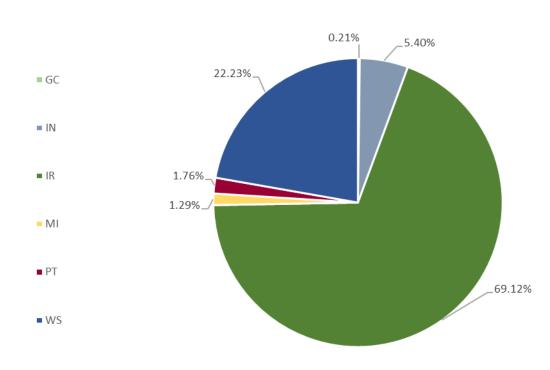
## Reported Groundwater Use by Type, 2020 (Agricultural Use Removed)



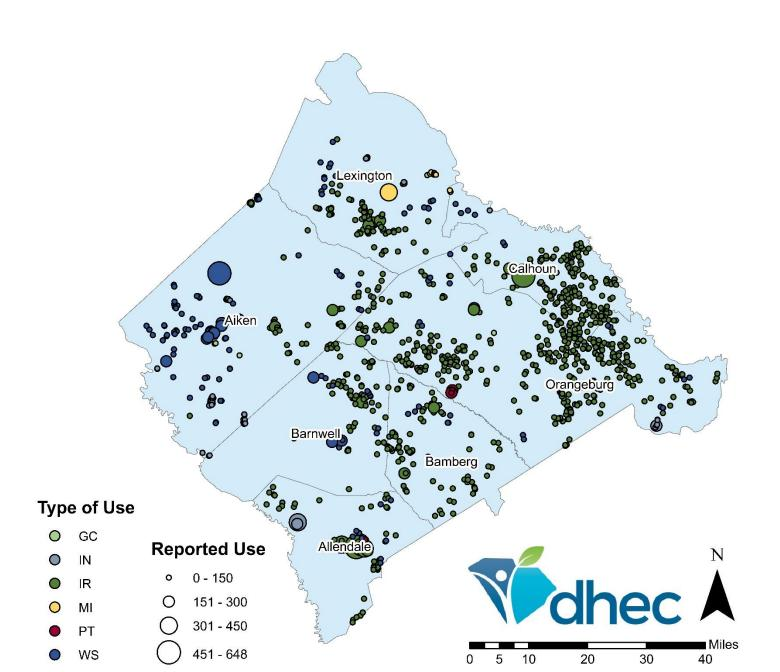
## Reported Groundwater Use by Type, 2020

#### Reported Groundwater Use by Type, 2020

Type Use	MGY
GC	79.27
IN	2,075.34
IR	26,576.88
MI	495.72
PT	676.72
WS	8,548.67
TOTAL	38,452.98



#### **Active Western Wells with 2020 Reported Use**

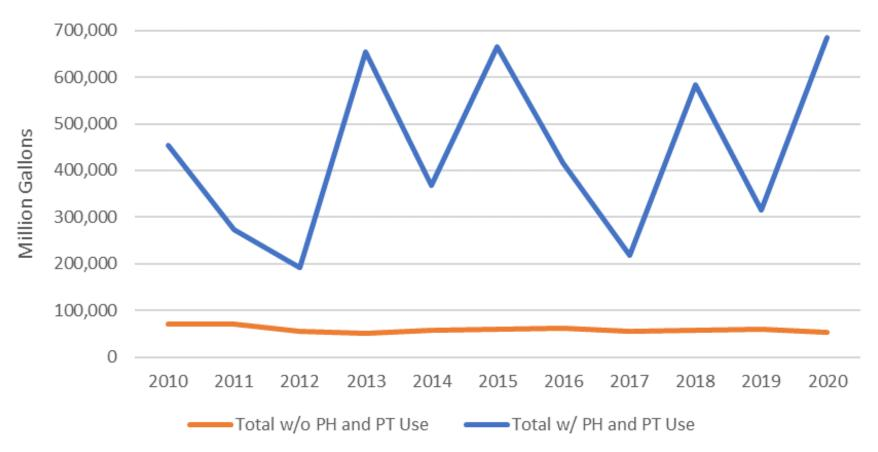


# 2020 Surface Water Use Update

Courtney Kemmer

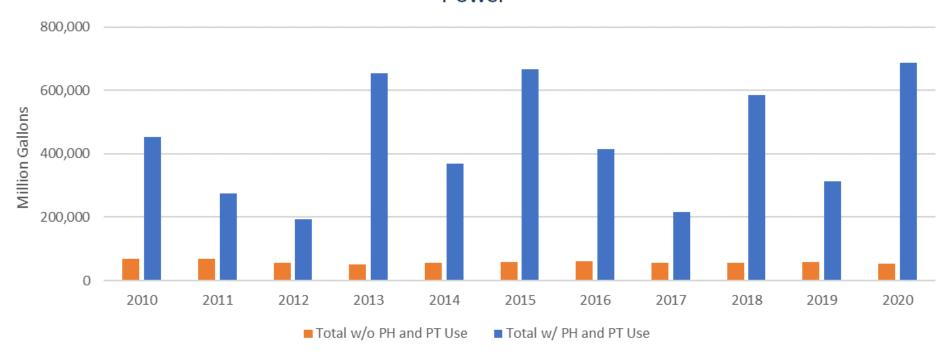
Healthy People. Healthy Communities.

## Western Total Reported Surface Water Use, 2010-2020, With and Without Power



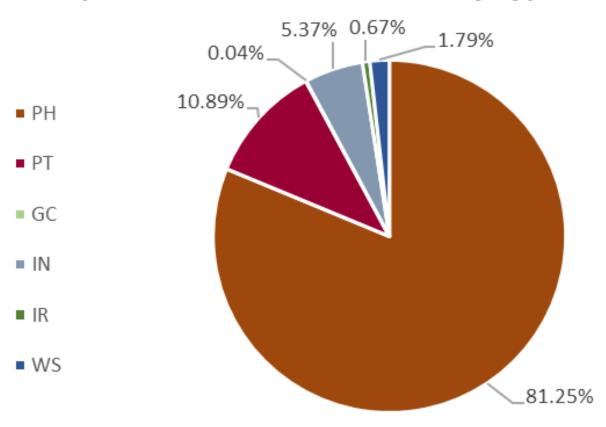
Healthy People. Healthy Communities.

### Western Total Reported Surface Water Use, 2010-2020, With and Without Power



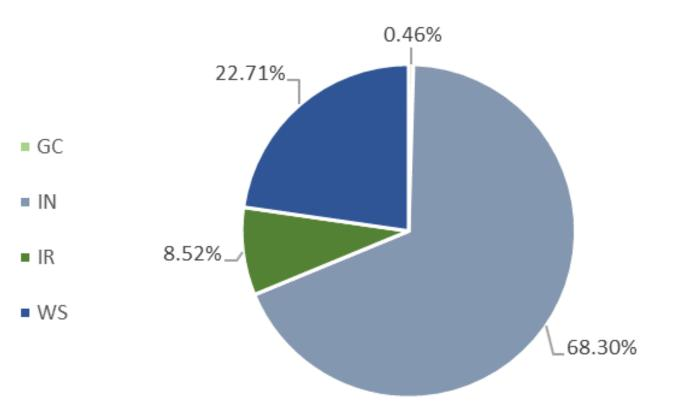
Healthy People. Healthy Communities.

#### Reported Surface Water Use by Type, 2020



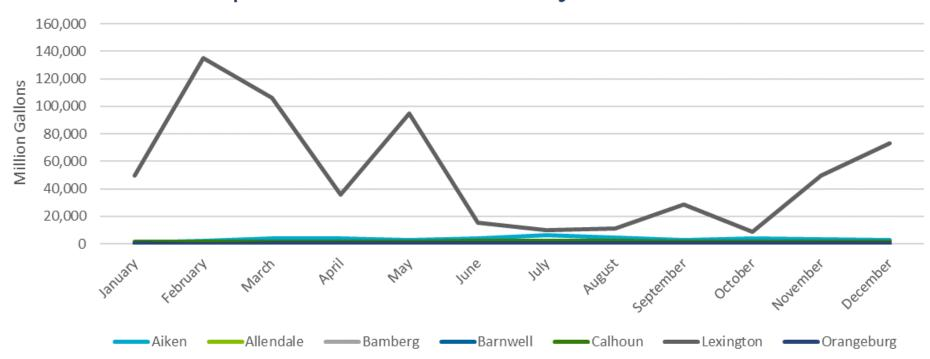


## Reported Surface Water Use by Type, 2020, Without Power Use



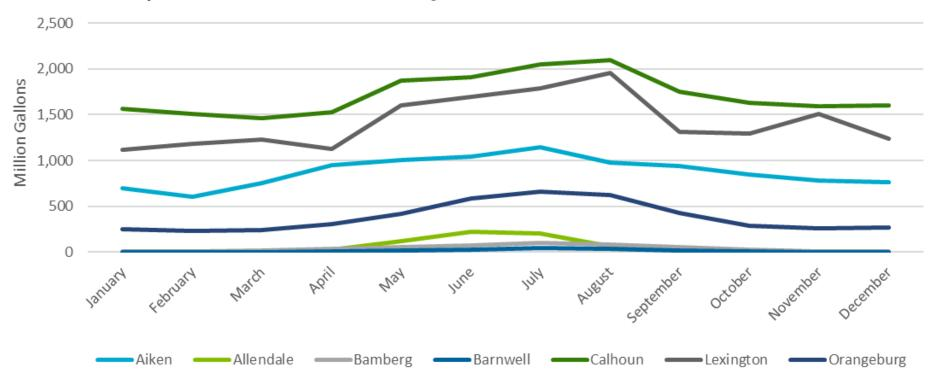
Healthy People. Healthy Communities.

#### Reported Surface Water Use by Month, 2020



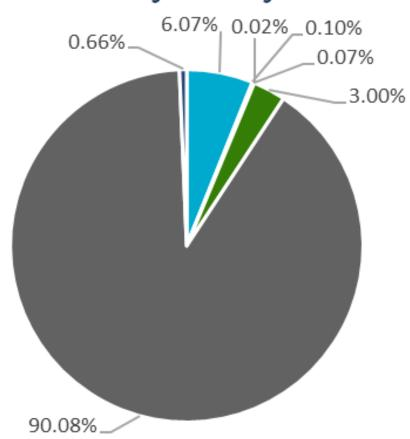
Healthy People. Healthy Communities.

#### Reported Surface Water by Month, 2020 (Without Power)

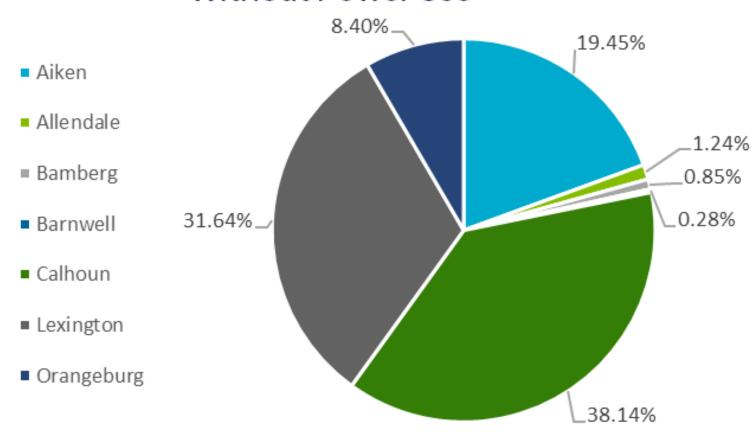


#### Reported Surface Water Use by County, 2020

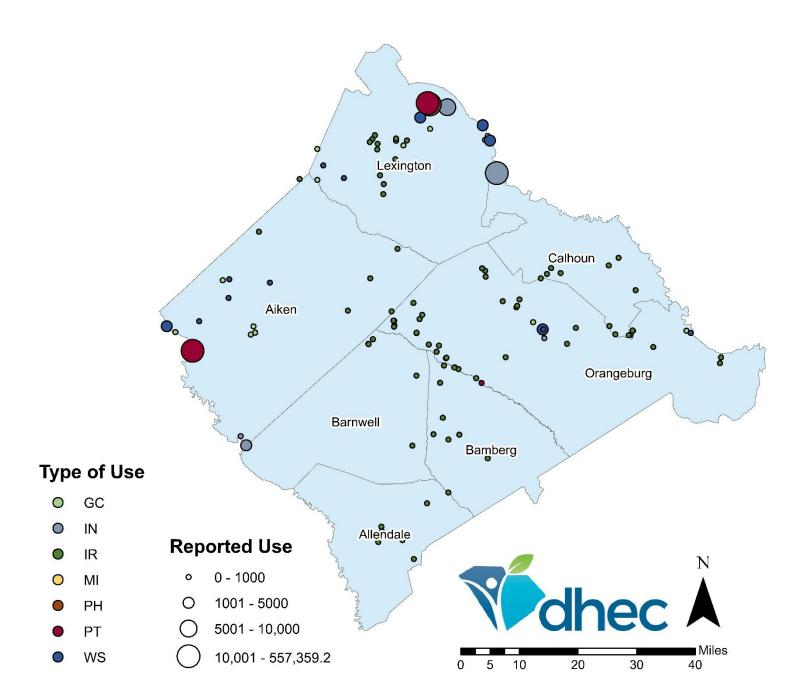
- Aiken
- Allendale
- Bamberg
- Barnwell
- Calhoun
- Lexington
- Orangeburg



#### Reported Surface Water Use by County, 2020, Without Power Use



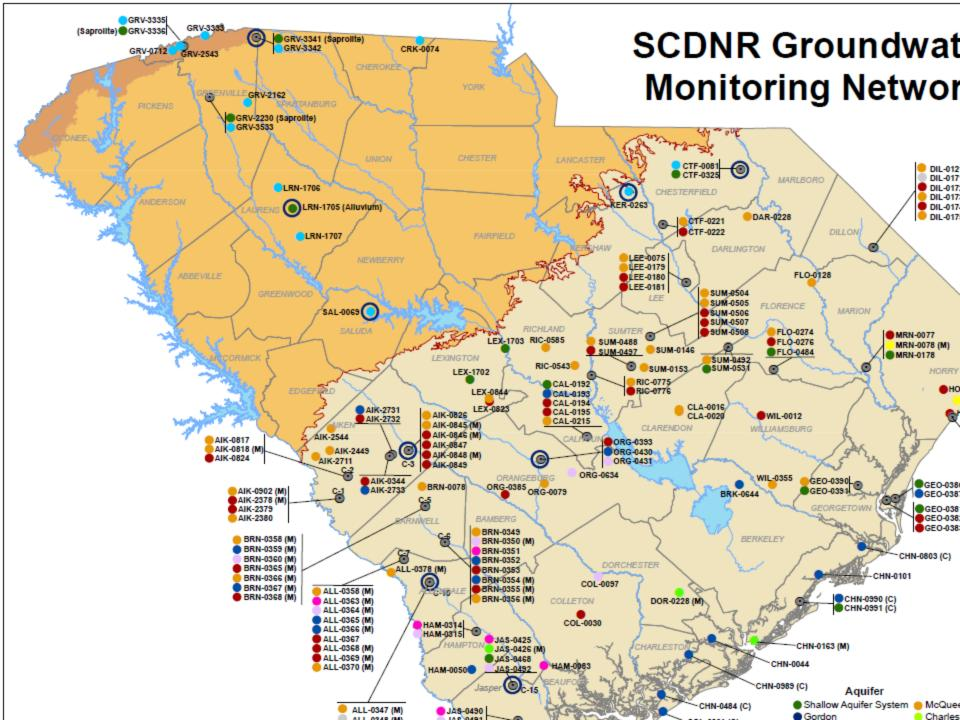
#### **Active Western Intakes with 2020 Reported Use**

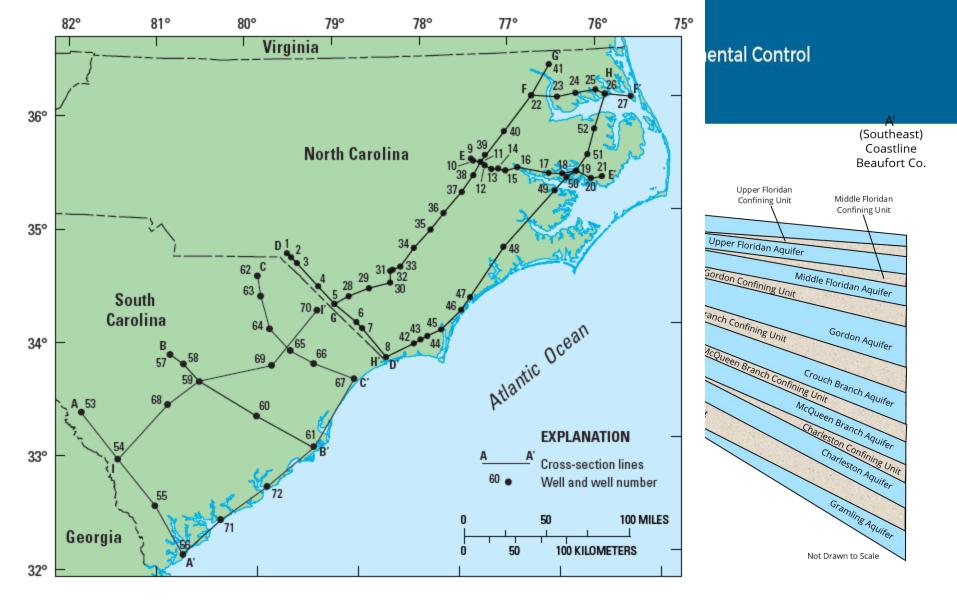




## Groundwater Conditions Update

Andrea Hughes, PhD



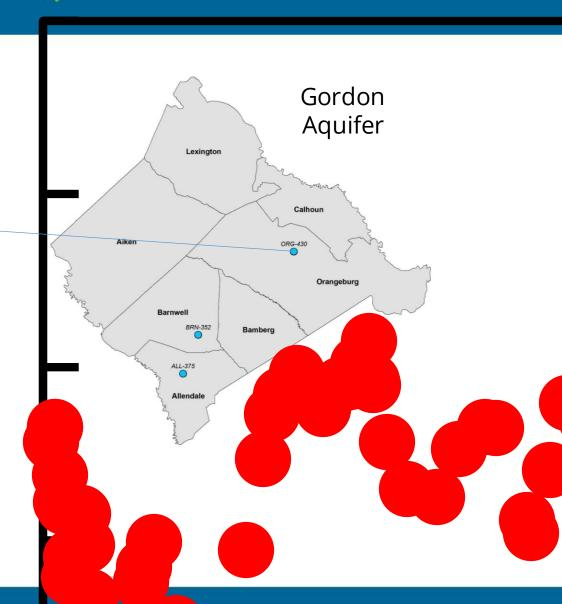


Modified from Gellici and Lautier, 2010



Healthy People. Healthy Communities.

185 (180 (180) (180) (180) (180) (180) (180) (180) (180) (190)

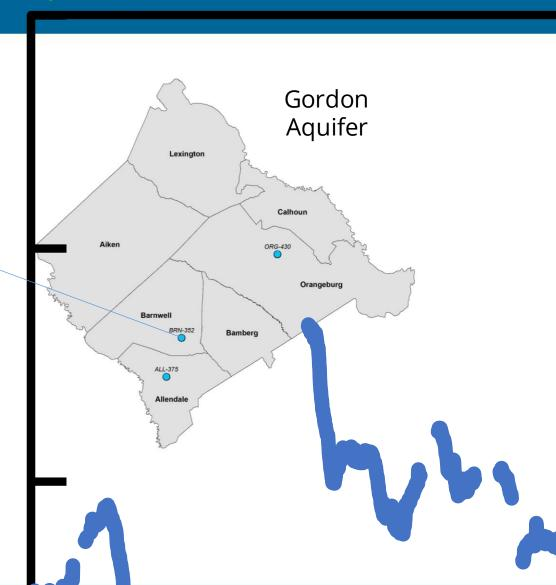




Healthy People. Healthy Communities.

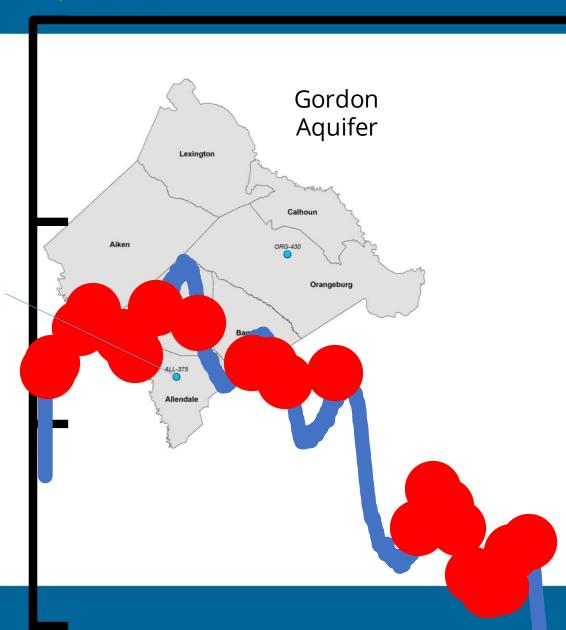
Mater Level (ft MSL) 170 165 160 155 150

BRN-0352: Gordon





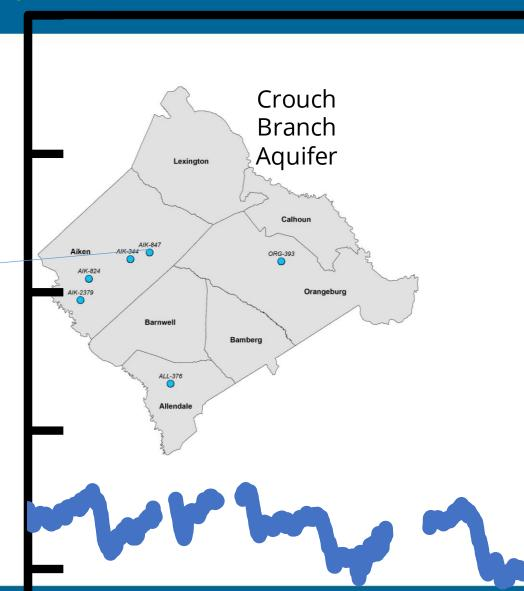
Healthy People. Healthy Communities.





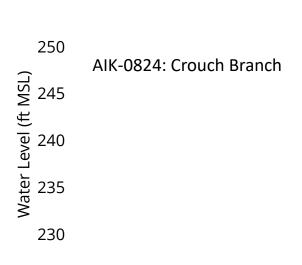
Healthy People. Healthy Communities.

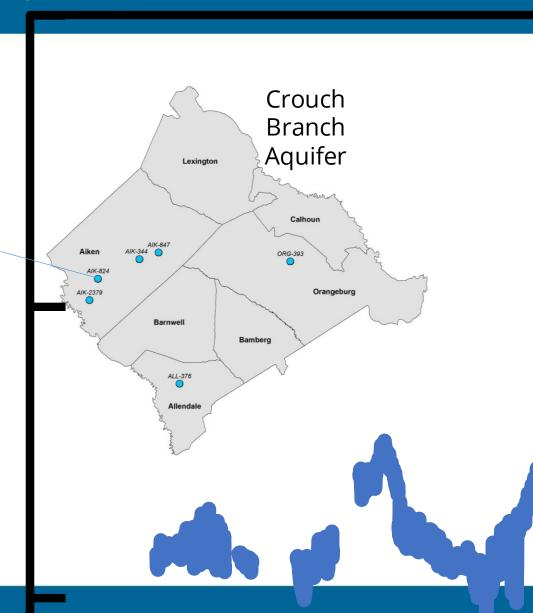
AIK-0847: Crouch Branch





Healthy People. Healthy Communities.

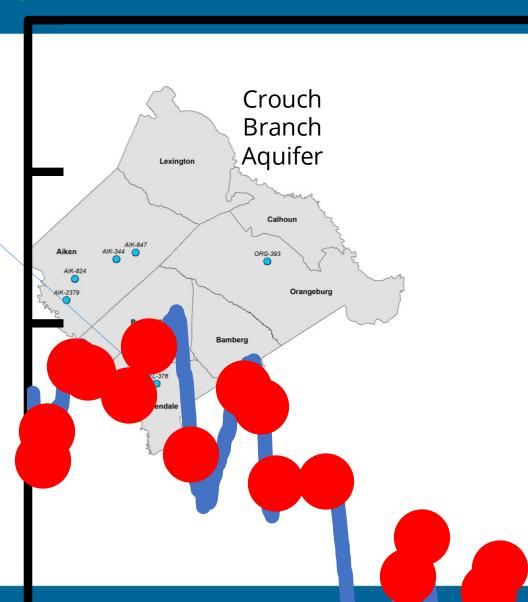






Healthy People. Healthy Communities.

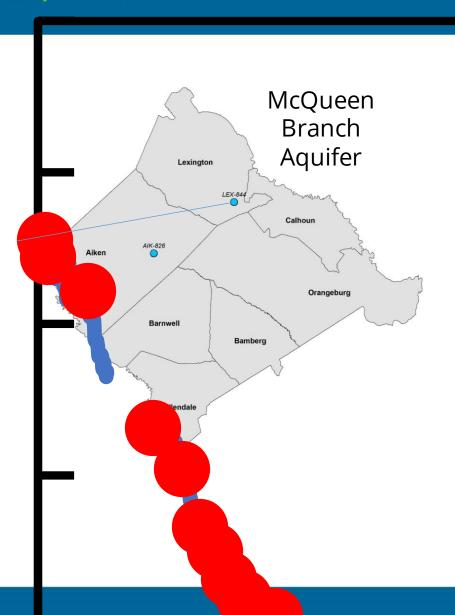
160 (155 ALL-0376: Crouch Branch 150 #J 145 140 135 130 125 120





Healthy People. Healthy Communities.

LEX-0844: McQueen Branch



Healthy People. Healthy Communities.

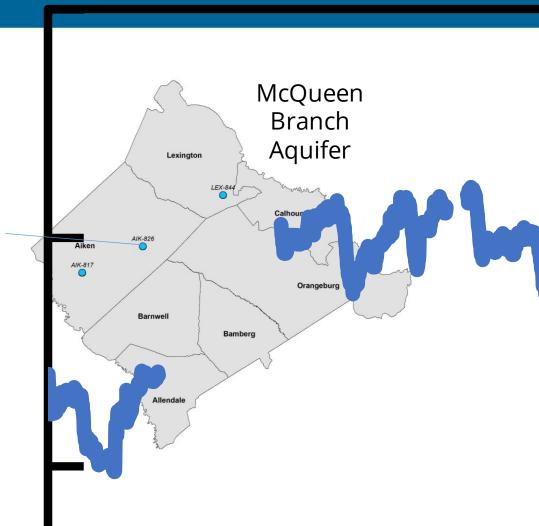
AIK-0826: McQueen Branch

(TSW #) 270

Page 265

260

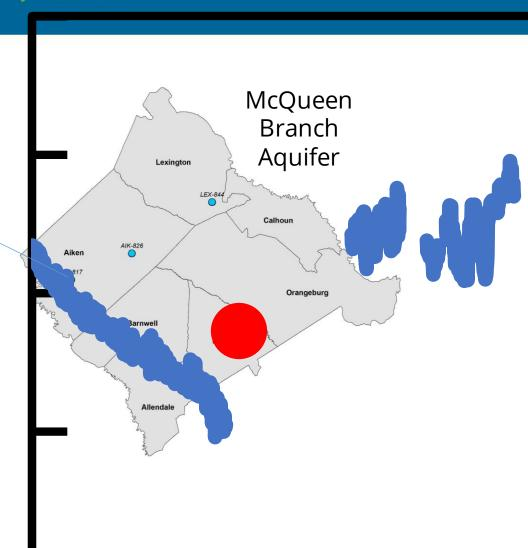
255





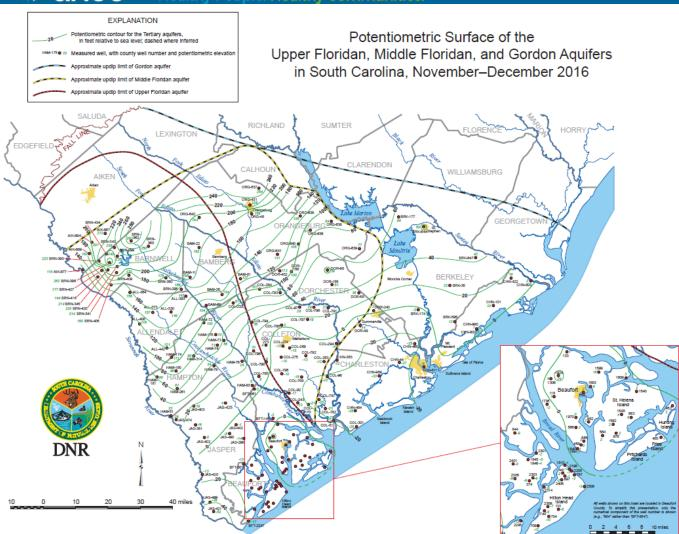
Healthy People. Healthy Communities.

AIK-0817: McQueen Branch





Healthy People. Healthy Communities.

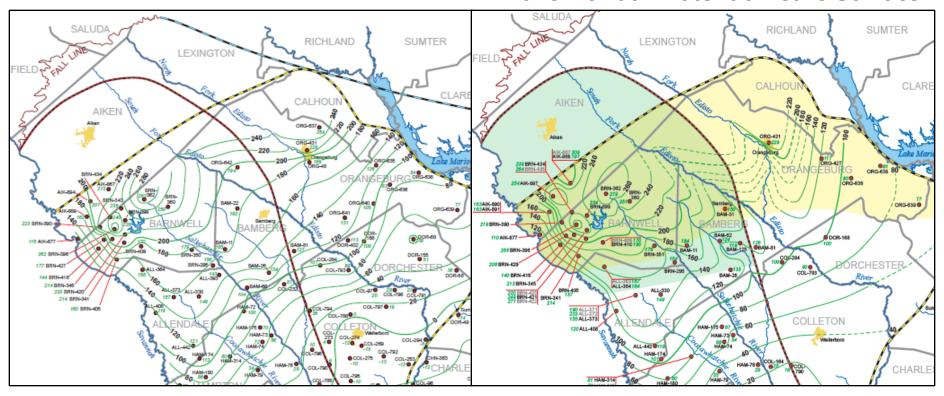




Healthy People. Healthy Communities.

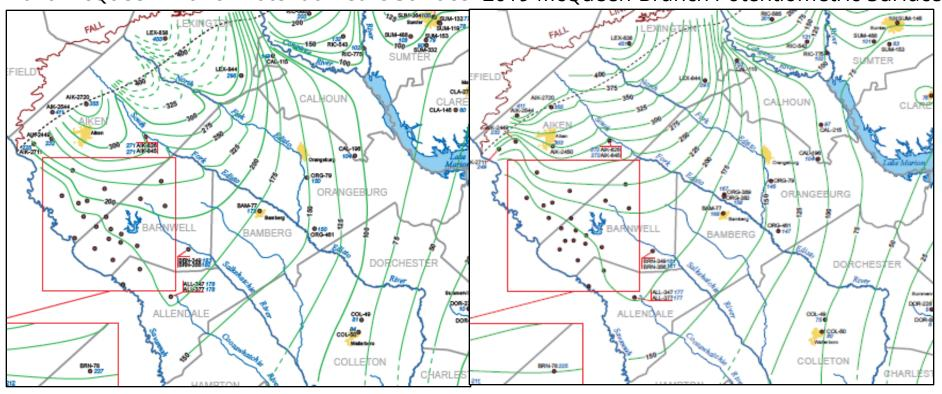
#### 2016 Floridan/Gordon Potentiometric Surface

### 2018 Floridan Potentiometric Surface



Healthy People. Healthy Communities.

### 2016 McQueen Branch Potentiometric Surface 2019 McQueen Branch Potentiometric Surface





# Statewide Water Update

Leigh Anne Monroe

Healthy People. Healthy Communities.

# USGS Model Update (In Development)

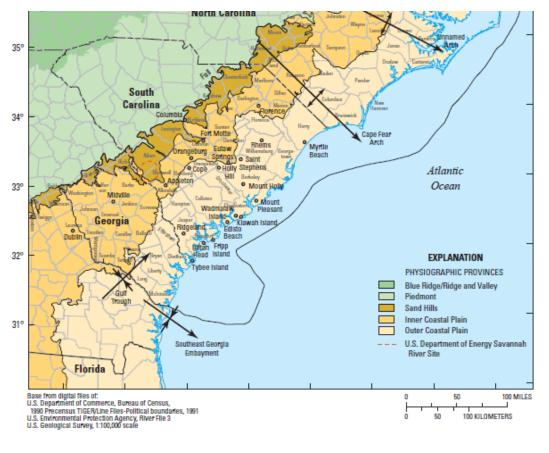




Figure B1. Location of the study area, major geological features, and the Atlantic Coastal Plain of North and South Carolina.

# Surface Water Regulations

- Notice of Drafting in State Register August 27, 2021
- Workgroup Meetings In-Process
  - Meeting 1: September 23, 2021
  - Meeting 2: October 21, 2021
  - Meeting 3: December 9th, 2021
- Updates can be found at:
  - https://scdhec.gov/surface-water-stakeholder-workgroup

# State Water Planning

Edisto River Basin Council Meetings: <a href="http://hydrology.dnr.sc.gov/edisto-basin-planning.html">http://hydrology.dnr.sc.gov/edisto-basin-planning.html</a>

Next meeting: November 17<sup>th</sup>, 2021 9am-2pm

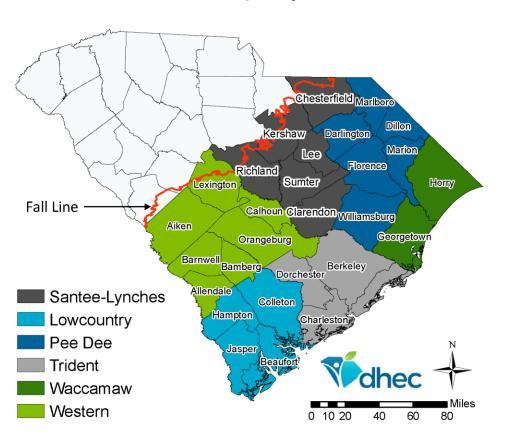
Broad River Basin Council Meetings: <a href="http://hydrology.dnr.sc.gov/broad-basin-planning.html">http://hydrology.dnr.sc.gov/broad-basin-planning.html</a>

First two public meetings for Broad River Basin Council: November 8<sup>th</sup> and November 9<sup>th</sup>

Scott Harder: <a href="mailto:harders@dnr.sc.gov">harders@dnr.sc.gov</a>

# Santee Lynches Capacity Use Area

### South Carolina Capacity Use Counties



- Approved by the DHEC Board July 15, 2021
- Groundwater Management Plan in development
  - Meeting #1 Oct. 6, 2021
  - Meeting #2 Nov. 3, 2021
  - Meeting #3 Dec. 1, 2021

https://scdhec.gov/BOW/groundwater--use-reporting/groundwatermanagement-planning/santeelynches-area-preliminary



# South Carolina Department of Health and Environmental Control Healthy People. Healthy Communities.

## How to Participate

Unmute to indicate you would like to speak

Unmuted lines will be called on to speak

Click the Hand Raise icon to be called on to speak



Hand Raise (click this icon to indicate you would like to speak)



Muted (no one in the meeting can hear you)



Unmuted (everyone in the meeting can hear you)





# South Carolina Department of Health and Environmental Control Healthy People, Healthy Communities.

# **CONTACT US**

WCUA Coordinator
Courtney Kemmer
803-898-3952
kemmerca@dhec.sc.gov

Manager
Leigh Anne Monroe
803-898-2415
monroela@dhec.sc.gov

Dr. Andrea Hughes 803-898-4318 hughesal@dhec.sc.gov

## **Questions, Comments and Discussion**

### **Stay Connected**









